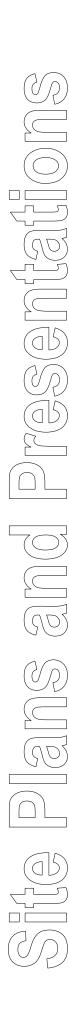
Public Document Pack





Planning Committee

Wed 20 Mar 2024 7.00 pm

Council Chamber Town Hall Redditch



If you have any queries on this Agenda please contact

Gavin Day Democratic Services Officer

Town Hall, Walter Stranz Square, Redditch, B98 8AH Tel: (01527) 64252 (Ext. 3304) e.mail: gavin.day@bromsgroveandredditch.gov.uk



Planning

Wednesday, 20th March, 2024

7.00 pm

Council Chamber Town Hall

Agenda

Membership:

Cllrs: Peter Fleming (Chair)

Imran Altaf (Vice-Chair)

Juma Begum Andrew Fry Bill Hartnett Chris Holz Sid Khan

Anthony Lovell Timothy Pearman

5. 21/01830/FUL - Land West Of, Hither Green Lane, Redditch, Worcestershire, B98 9AZ (Pages 5 - 44)



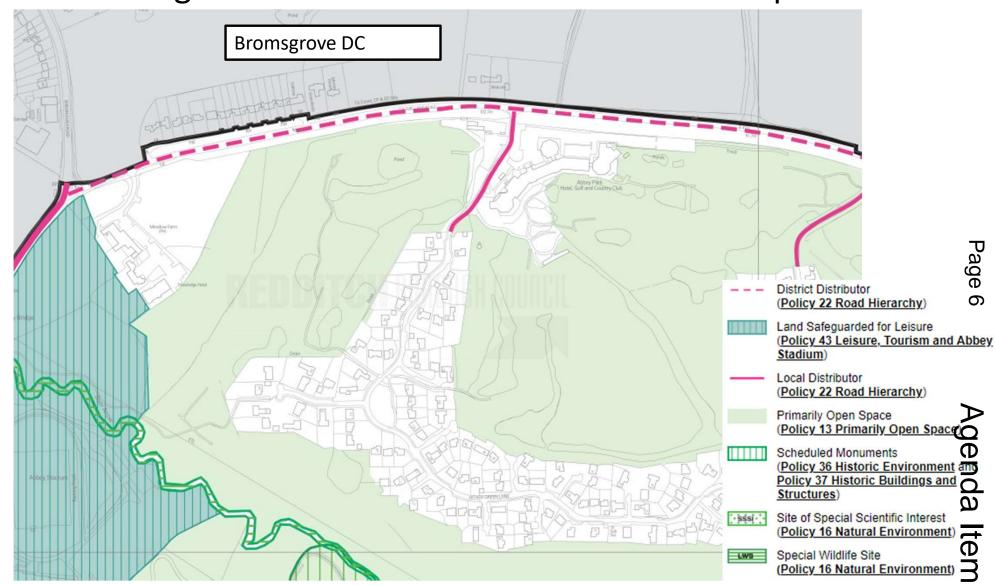
21/01830/FUL

Land West Of, Hither Green Lane, Redditch, Worcestershire, B98 9AZ

Residential development (Class C3) with a vehicular access point onto Hither Green Lane, play areas, public open space including footways and cycleways, sustainable urban drainage systems and all other ancillary and enabling infrastructure

Recommendation: delegate to grant subject to conditions and a legal agreement

Borough of Redditch Local Plan Allocation Map

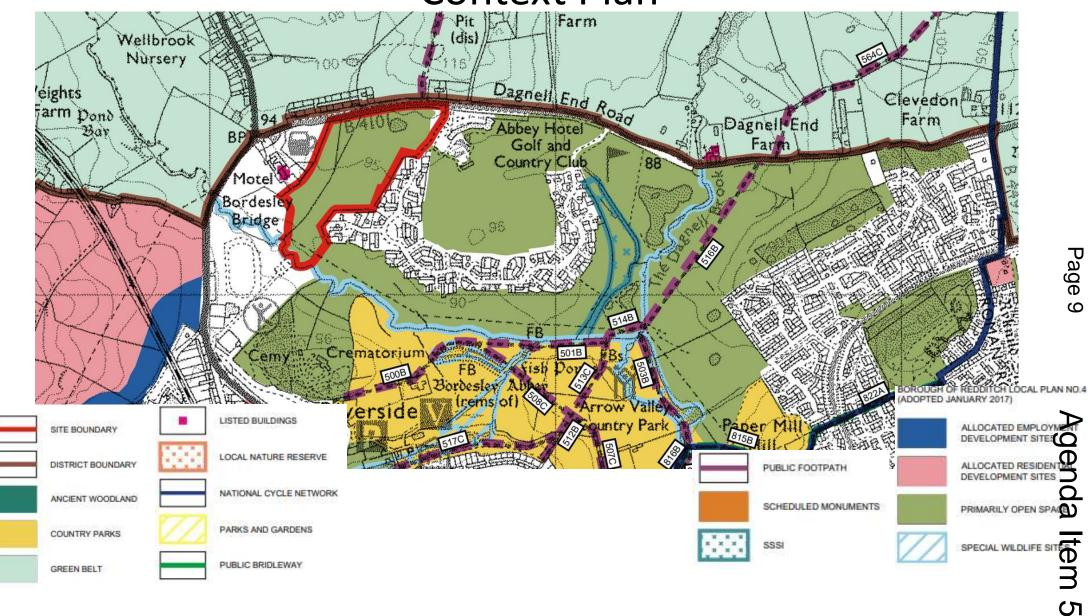




Satellite View



Context Plan



Site Images



View east from the permissive footpath intersecting the site near its southern edge

View west from the permissive footpath intersecting the site near its southern edge



View north into the site from the permissive footpath intersecting the site near it's southern edge



View looking north west into the site from the start of the permissive footpath into site from Hither Green Lane



View north
towards the site
from the north
western edge of
the existing
housing on Hither
Green Lane



View north west towards the site from the entrance of The Abbey Hotel



View south east towards the site from the end of footpath 628C on Dagnell End Road



View south west towards the site from the end of footpath 628C on Dagnell End Road



View south west towards the site from footpath 628C



View south west towards the site from the front of property no.3 on Dagnell End Road



View east towards the site from the southern edge of Meadow Farm Pub car park



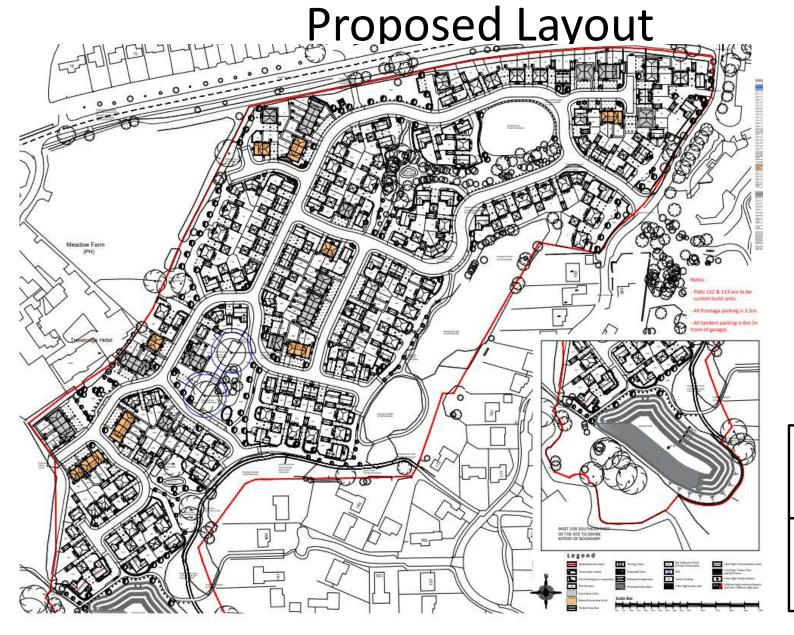
View north east towards the site from the A441 adjacent to the River Arrow

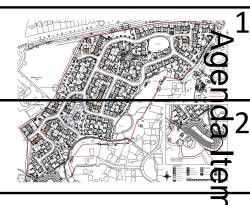


View looking south east towards the site from the A441 adjacent to the River Arrow



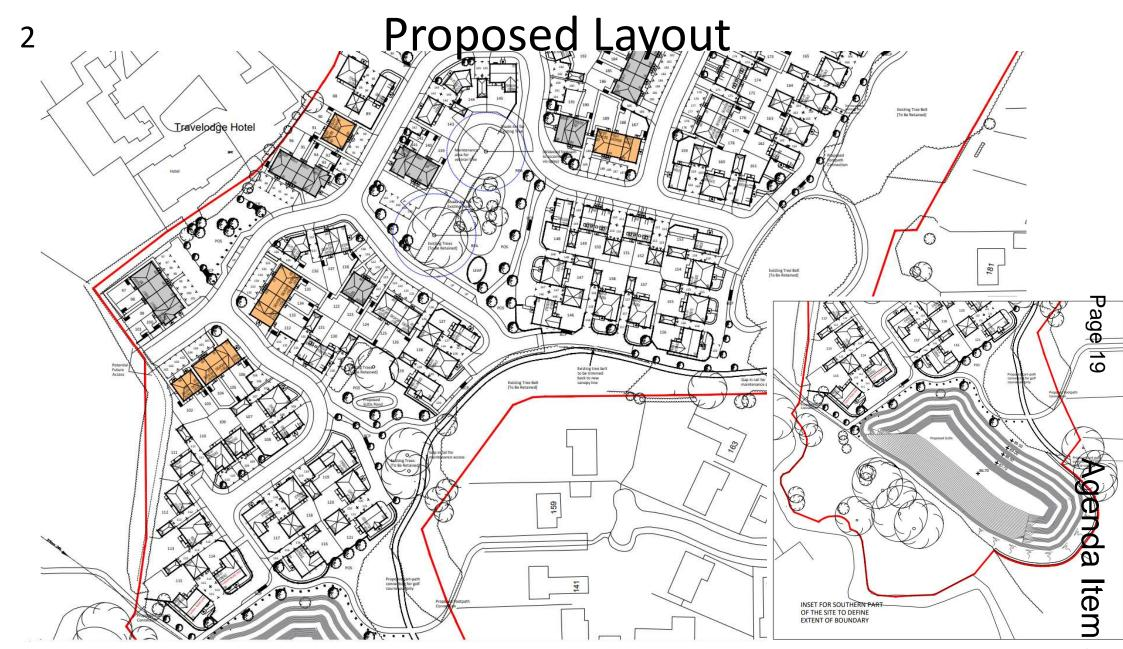
View looking east towards the site from the hill next to Abbey Stadium running track





Proposed Layout



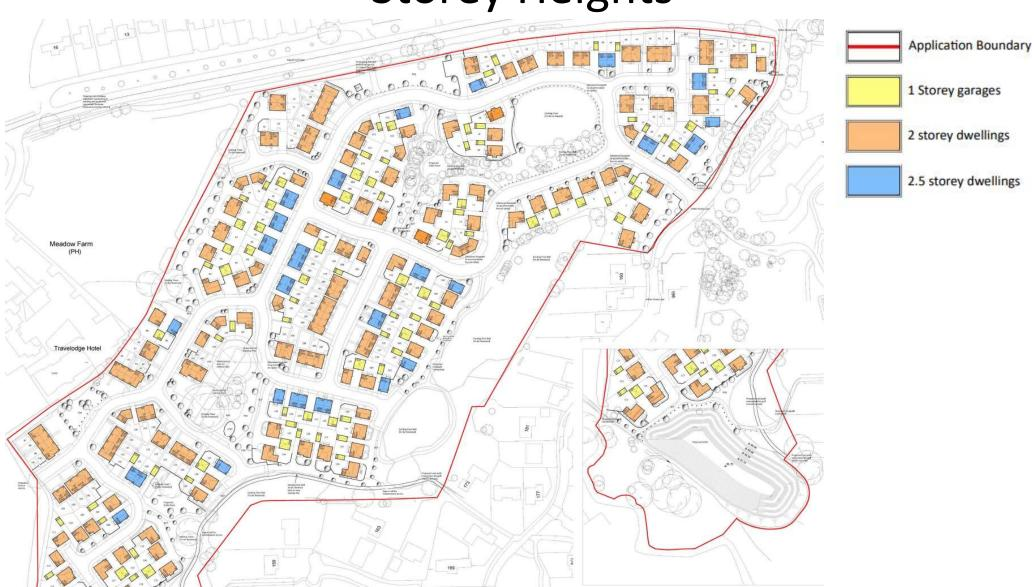


Proposed Layout

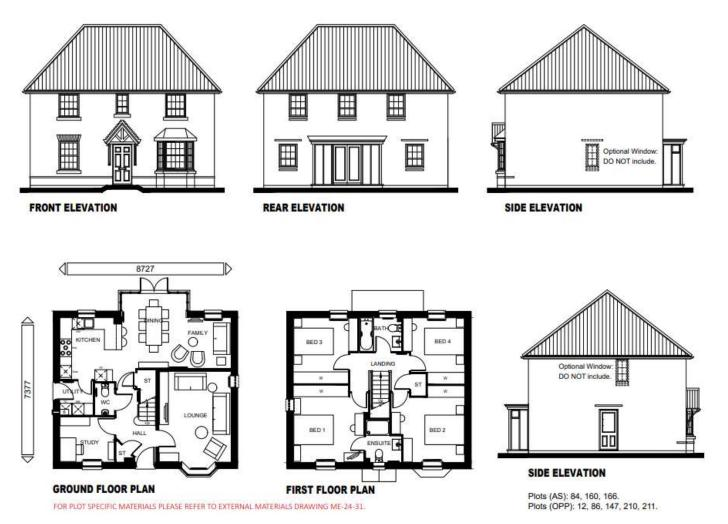




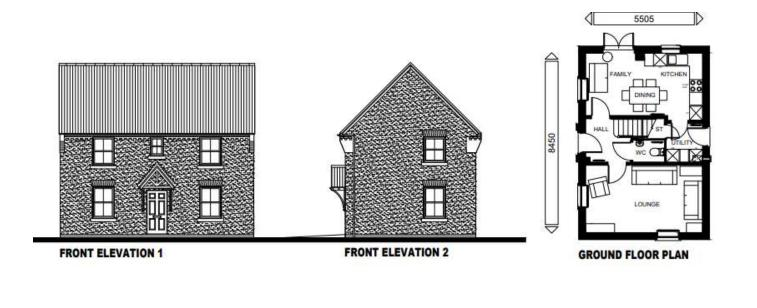
Storey Heights



Examples of Proposed Dwelling Types



Bradgate 4 bed –Detached (Market)

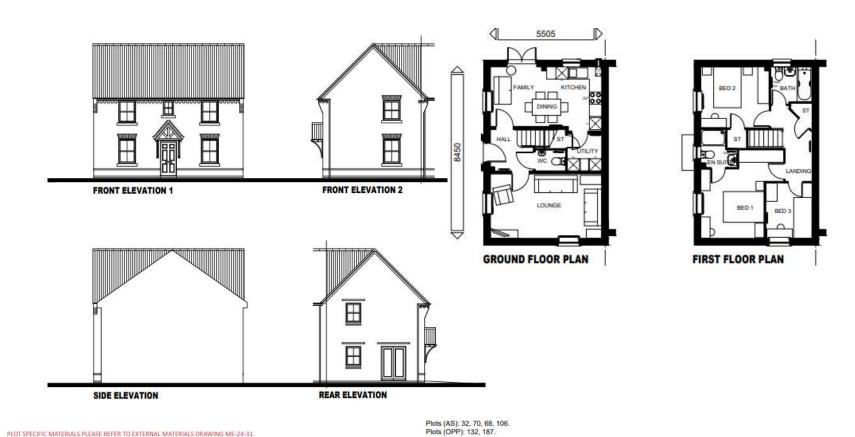




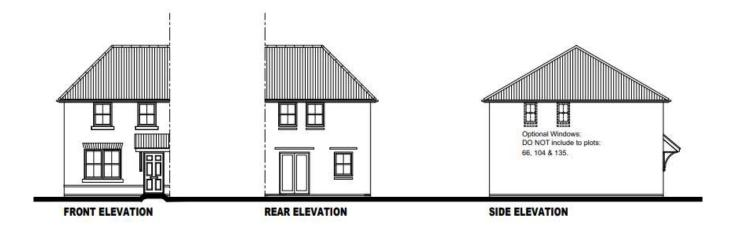
Hadley 3 bed –Detached (Market)



Kennett 3 bed – Semi Detached (Market)



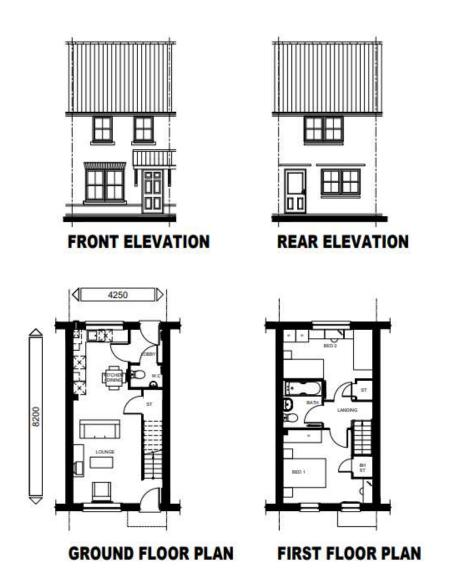
Hadley 3 bed – Semi Detached (Affordable)





Plots (AS): 91, 135, 189, 200. Plots (OPP): 66, 69, 90, 104, 199.

Archford 3 bed – Semi Detached (Affordable)



Plots (AS): 64, 95, 140, 184, 185. Plots (OPP): 62, 63, 94, 180, 183.

SH50 2 bed – Semi Detached (Affordable)

Landscaping





PROPOSED SITE BOUNDARY



EXISTING VEGETATION





PROPOSED LAP



PROPOSED EQUIPPED NATURAL PLAY AREA



PROPOSED STREET TREES



PROPOSED AMENITY GRASSLAND



PROPOSED ORNAMENTAL HEDGEROW PLANTING ON PROPERTY FRONTAGES



PROPOSED NATIVE HEDGEROW



PROPOSED SCRUB GRASSLAND MOSAIC



PROPOSED SPECIES RICH GRASSLAND



PROPOSED SUDS POND



PROPOSED DAMP GRASSLAND



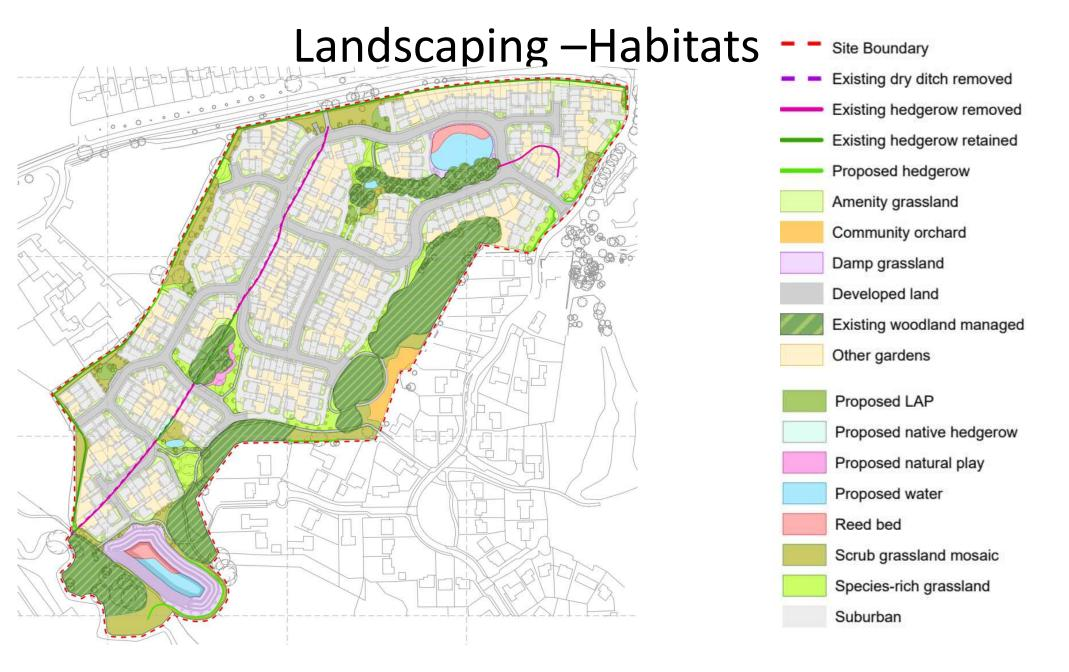
PROPOSED REED BEDS

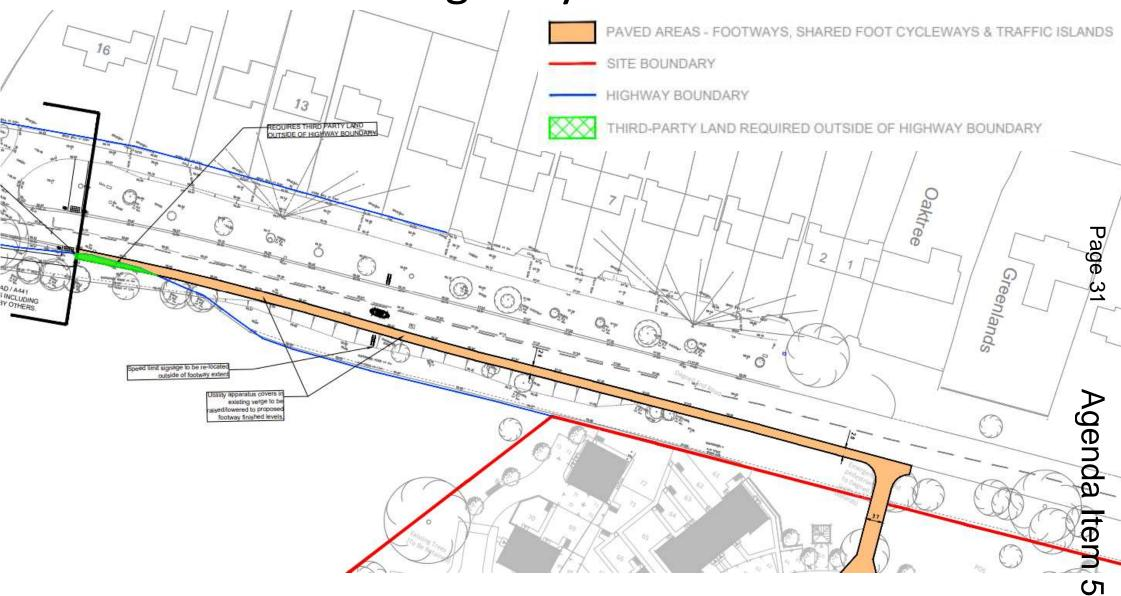


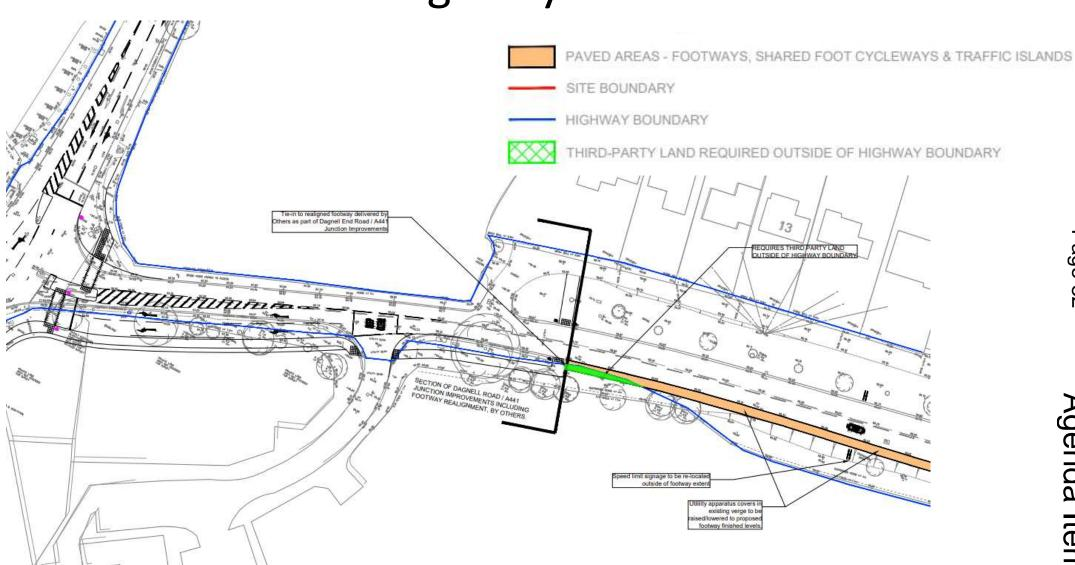
PROPOSED NATIVE ORCHARD PLANTING WITH LOCAL SPECI APPLE AND PEAR TREES



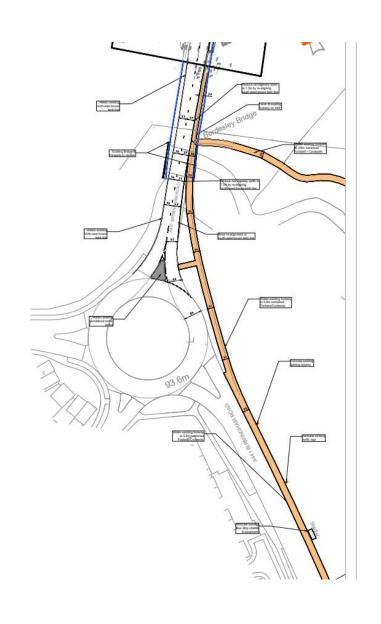
PROPOSED HOGGIN PATHS

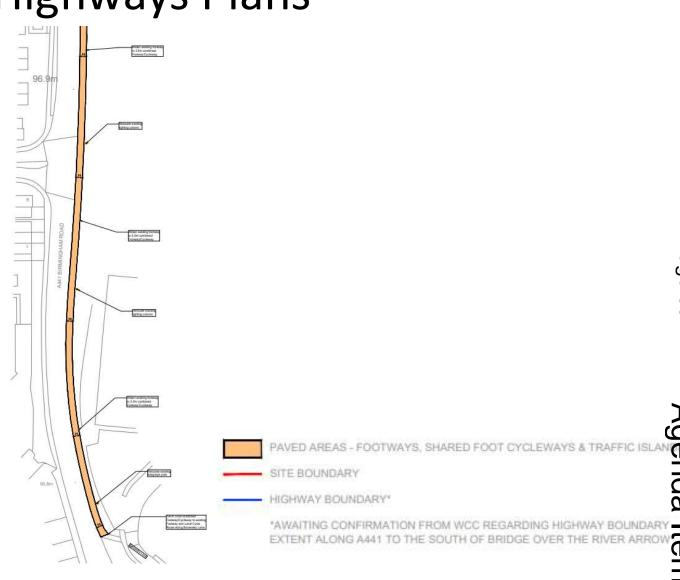


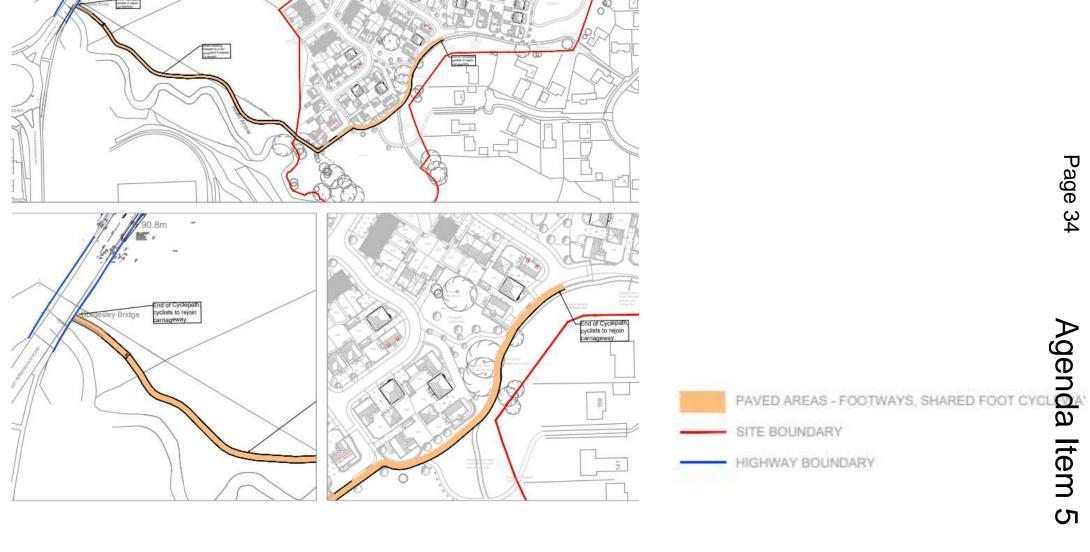




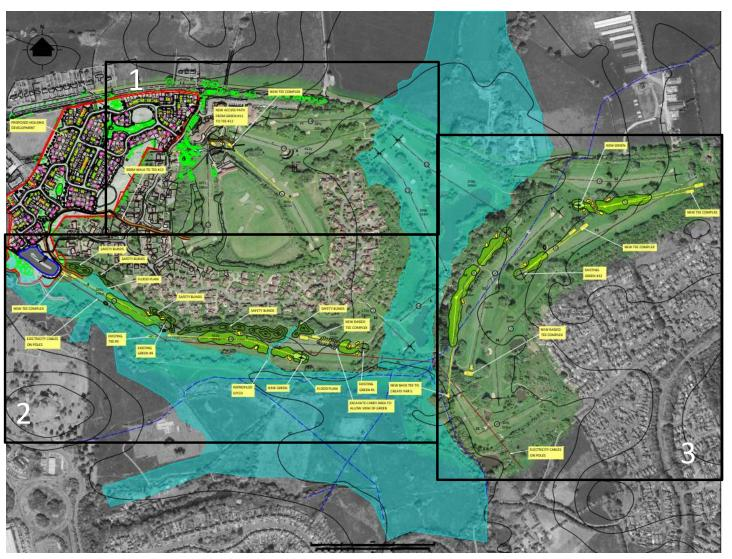
5

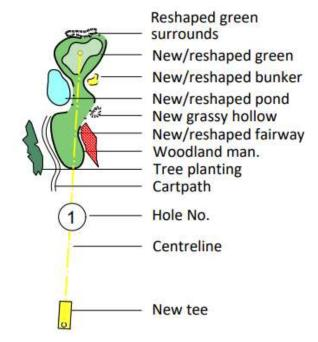






Golf Club Plan





Ownership Boundary

Existing Footpaths

SSSI Area

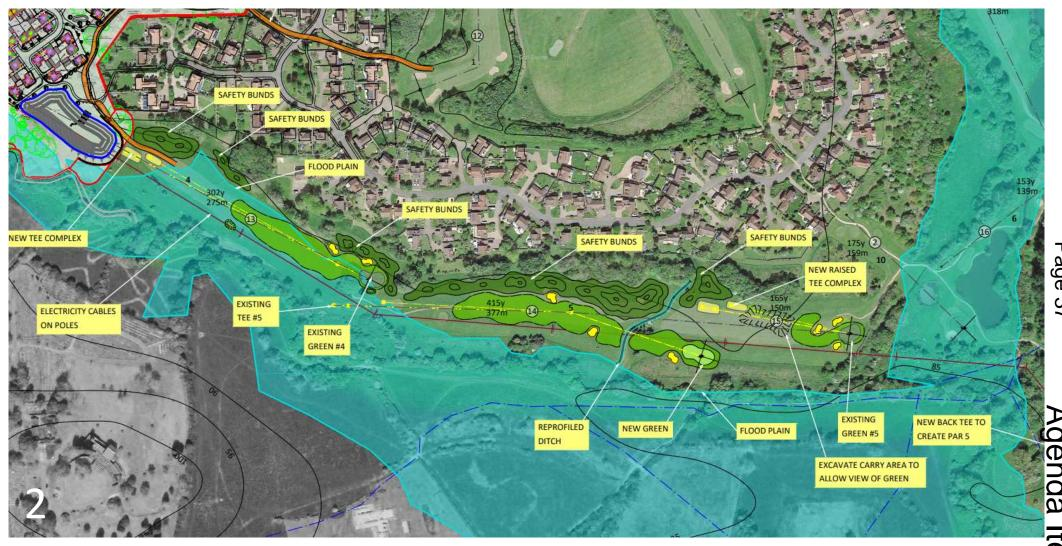
Electric Cables on Pylons

Existing 5m Contours

Attenuation Lake

Flood Plain Extent





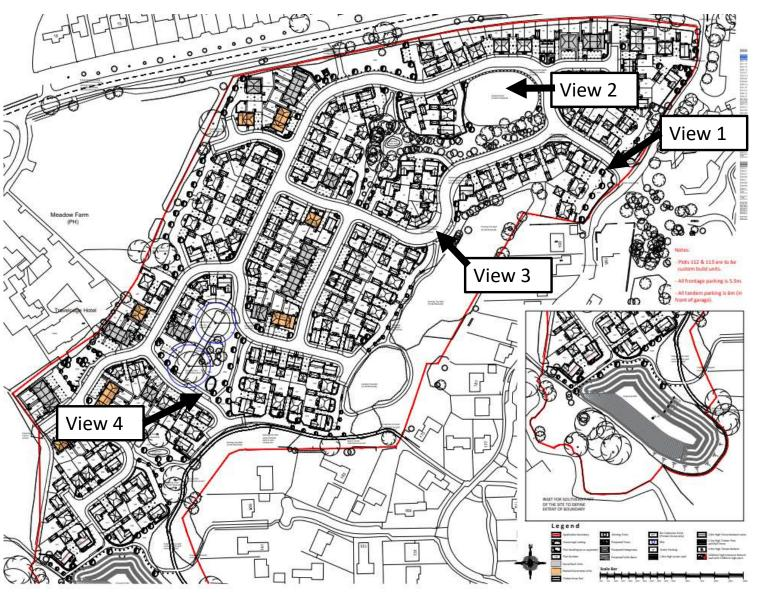
Page 37

Agenda Item

5



Illustrative Views











This page is intentionally left blank